
# **Accessing Montana Statistics**

A Workshop Montana State Library

January 23, 2024

Kimberly Davis, Data Dissemination & Training BranchU.S. Census Bureau, Data Dissemination and Training Branch





## **Data Dissemination & Training Branch**

**Bring our data experts to you:** re<u>quest</u> a free data training for your organization at <u>Census.askdata@census.gov</u> or at 1-844-ASK-DATA

QuickFacts Albany County, Wyoming; United States QuickFacts provides statistics for all states and counties, and for cities and	towns with a population of \$ 000 or m						What's No	aw & FAQs 🕽	
Q Enter state, county, city, town, or zip code	<b>•</b>			TABLE	<b>.</b>	CHART	DASHBOARD	MORE	
Dashboard - Albany County, Wyoming									
	Veteran	s, 2017-2021							
					~			1	
All Topics	Q Albany County, Wyoming							+	
1 Veterans, 2017-2021	1,898						PLATTE	SOSI	
L PEOPLE									
Population									
Population Estimates, July 1, 2022, (V2022)	▲ 38,031								
Population estimates base, April 1, 2020, (V2022)	▲ 37,070	CARBON			ALBANY				
Population, percent change - April 1, 2020 (estimates base) to July 1, 2022 (V2022)	▲ 2.6%				ALBANT				
Population, Census, April 1, 2020	37,066								
Population, Census, April 1, 2010	36,299								
Age and Sex							LAR	AMIE	
Persons under 5 years, percent	4.15								
Persons under 18 years, percent	▲ 15.2%								
Persons 65 years and over, percent	۵ 13.3%								
Female persons, percent	A7.9%	1+512 813+1,0	9 🔲 1,081+3	2,220 🔳 2,231+1	5,740 🔳 5,762 -	245,171			
Race and Hispanic Origin		×							
White alone, percent	▲ 90.7%	For places on the map, populations of 5,000 or more are shown Selectable Not Selectable							
Black or African American alone, percent (a)	▲ 1.5%			Selectab	Not Not	Selectable			
American Indian and Alaska Native alone, percent (a)     Asian alone, percent (a)	▲ 1.2%								
Asian alone, percent     (a)     Native Hawaiian and Other Pacific Islander alone, percent     (a)	▲ 3.6% ▲ 0.1%	Albanu County	0	2,700	5,4	00	8,100	10,800	
Two or More Races, percent	△ 0.1% △ 2.8%	Albany County, Wyoming							
Hispanic or Latino, percent (b)	A 10.0%	Q Big Horn County, Wyoming						_	
White alone, not Hispanic or Latino, percent	▲ 82.2%	Campbell County,						_	
Population Characteristics			_					_	
1 Veterans, 2017-2021	1,898	Carbon County, H Wyoming							
Foreign born persons, percent, 2017-2021	0.8%	Converse County,							
Housing Housing units, July 1, 2022, (V2022)	18.868	Crook County, 4		-					
Housing units, July 1, 2022, (V2022)     Owner-occupied housing unit rate, 2017-2021	18.868							_	
Owner-occupied housing unit rate, 2017-2021     Median value of owner-occupied housing units, 2017-2021	\$247,100	C Fremont County, Wyoming							
Median value of owner-occupied hosping units, 2017/2021     Median selected monthly owner costs -with a mortgage, 2017-2021	\$1.645	Goshen County, H							
Median selected monthly owner costs -without a mortgage, 2017-2021	\$458	A Hot Springs							
Median gross rent, 2017-2021	\$851								
Pulldiss semilts 2022	120	Q Johnson County,							

## Census Academy: Your Learning Hub for Data Skills

Learn how to access and use Census Bureau data your way through our how-to Data Gem videos and in-depth courses, webinars, and tutorials.

#### **Census Academy**

Offering online learning opportunities through:

#### ✓ Data Gems

These short "how-to" videos are an easy and quick way to increase your knowledge of Census data. Get them in your inbox!

86.6

#### ✓ <u>Courses</u>

You will learn-at-your-own-pace with these video-tutorials designed for different skill levels.

#### ✓ <u>Webinars</u>

Learn about our data releases and tools while attending these live virtual interactive classes.



https://www.census.gov/academy

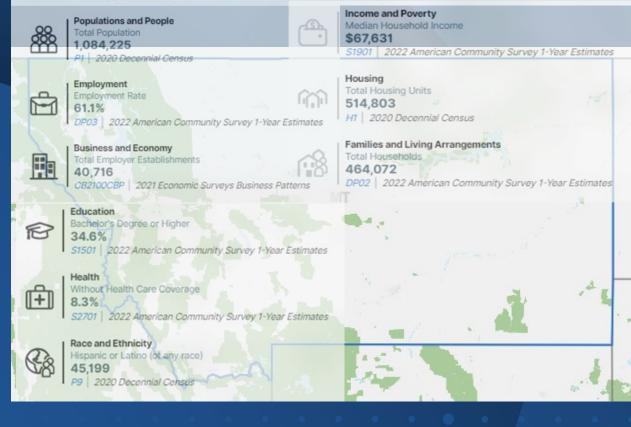
## **Objectives**

- ✓ Understand data sources & topics
- ✓ Comprehend geographic levels
- ✓ Review table types
- ✓ Navigating data.census.gov



# Montana

Montana has a land area of 145,509.2 square miles and a water area of 1,493.4 square miles. It is the 4th largest state by area. Montana is bordered by Idaho, South Dakota, Wyoming, and North Dakota.



## Agenda

- Census Topics
- Geography Matters
- Understanding Table Types
- Navigating census.gov
  - Hands-On Exercises



## Who Are We & What We Do

The Census Bureau's mission is to serve as the nation's leading provider of quality data about its people and economy.

- Operate under Title 13 and 26 of the U.S. Code
- Conduct collection on behalf of the Census Bureau and other Federal organizations
- Modernize Federal Statistics
- International Programs



#### **Key Programs**

- **Every 5 years** Economic Census Census of Governments
- Every 10 years
  - Decennial Census of Population & Housing
- Ongoing Surveys & Programs
  - American Community Survey
  - Current Population Survey
  - Combining Data
  - Population Estimates

## **American Community Survey**

- The American Community Survey (ACS) helps local officials, community leaders, and businesses understand the changes taking place in their communities. It is the premier source for detailed population and housing information about our nation.
- Surveys 3.5 million
- Helps informs how trillions of dollars in federal funds are distributed each year
- Covers 40+ topics, supports over 300 evidencebased Federal government uses, & produces 11 billion estimates each year



- Three key annual data releases:
  - 1-year Estimates Release for geographic areas with a populations 65,000+
  - 1-year Supplemental Estimates Release for geographic areas with a populations of 20,000+
  - 5-year Estimates Released for all areas down to a Census Tract and some Block Groups

https://www.census.gov/programs-surveys/acs

## Navigating census.gov

- **Topics** Index of all topics A-Z, includes most searched subjects
- Data & Maps Includes most used tools, full list of data tools and apps
- Surveys & Programs Sources list of data collection programs
- **Resource Library** Collection of dynamic data products, videos, infographics, fats sheets publications
- Global Search (type in search) Smart search, returning information from all sources



# Measuring America's People, Places, and Economy

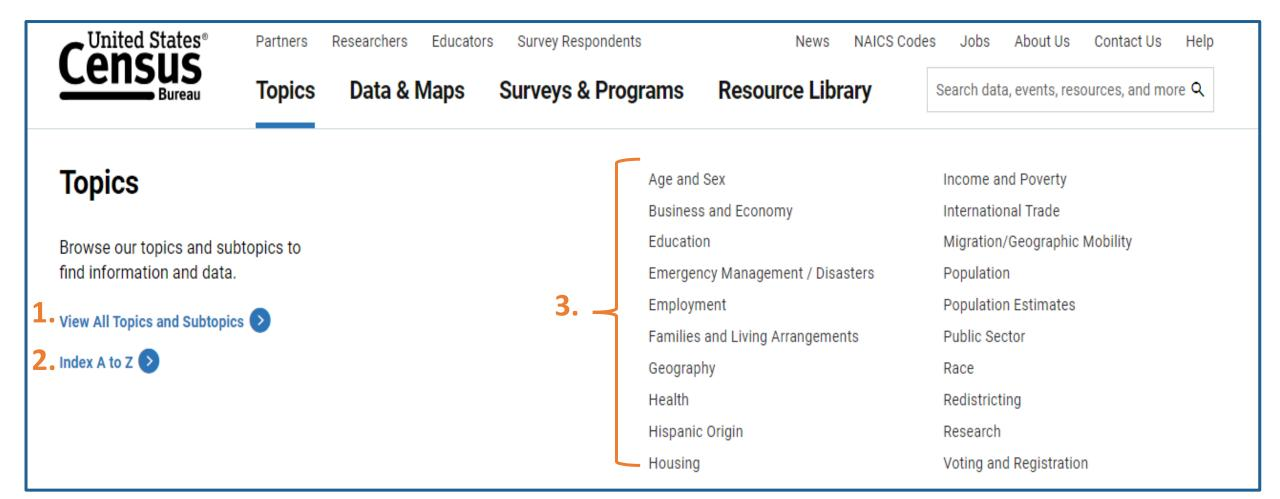
We Believe in the Power of Quality Data to Impact Public Life





#### Hover over Topics tab brings options to:

- 1. View All Topics and SubTopics
- 2. Search Index A-Z
- 3. Select from most sought-after topics





### View All Topics and SubTopics

### Topics

Census Bureau statistics are now organized by themes, or topics, making it easier for you to find what you need. Each topic and subtopic lists associated data, news, and more.

#### **Trending Topics and Subtopics**

Health Insurance

) Income

#### All Topics and Subtopics

#### Business and Economy 📀

The Census Bureau produces economic data across the entire economy on a monthly, quarterly, yearly, and five-year basis.

Poverty

🕀 Show Business and Economy Subtopics

#### Education 📀

The Census Bureau provides information on a variety of educational topics, from educational attainment and school enrollment to school costs and financing.

Show Education Subtopics

#### Emergency Management 💿

The U.S. Census Bureau produces timely local data that are critical to emergency planning, preparedness, and recovery efforts.

🕀 Show Emergency Management Subtopics

#### Employment 📀

The U.S. Census Bureau collects data that measure the state of the nation's workforce, including employment and unemployment levels, as well as weeks and hours worked.



#### Search Index A-Z

# Index A-Z

#### A|B|C|D|E|F|G|H|||J|K|L|M|N|O|P|Q|R|S|T|U|V|W|X|Y|Z

## Α

Accommodation and Food Services Sector - Economic Census Acquisition Management / Procurement Activities

Address List Review - Local Update of Census Addresses (LUCA)

Administrative and Support and Waste Management and Remediation Services Sector - Economic Census

Advance Monthly Retail Sales

Advisory Committee

African Americans - see Race

#### Age

- Age Data
- Age Search Information Genealogy
- Baby Boomers
- Elderly (65+) / Older (55+) Population
- Grandparents and Grandchildren

Agricultural Census - Dept of Agriculture





## **Employment**

The U.S. Census Bureau collects data that measure the state of the nation's workforce, including employment and unemployment levels, as well as weeks and

	Released January 17th, 2024
Employers: Private Sector Data include the number of employer and nonemployer firms, sales and receipts,	Advance Monthly Retail Sales December 2023 Report Released January 17th, 2024
Equal Employment Opportunity Tabulation The EEO Tabulation, based on American Community Survey data, highlights the	\$709.9 B
Labor Force Statistics Information about the nation's workforce, changes in employment rates and	
Work from Home Work from home refers to a worker's usage of the home as a workplace.	3
	<ul> <li>Data include the number of employer and nonemployer firms, sales and receipts,</li> <li>Equal Employment Opportunity Tabulation         The EEO Tabulation, based on American Community Survey data, highlights the     </li> <li>Labor Force Statistics         Information about the nation's workforce changes in employment rates and     </li> <li>Work from Home         Work from home refers to a worker's     </li> </ul>

#### News

View More 🕑

#### Press Release

**Business Formation Statistics Monthly Data** Release



-0.1%

**v** 

£

**U.S. ECONOMIC** 

**Business Inventories** November 2023 Report

All Economic Indicators 📀

INDICATORS

۸ 0.6%

## **Geography Matters**

- Geography Resources
- Geography Hierarchy
- Boundary Annexation Surveys

Within Our Surveys & Programs

About this Program

Data

Geographies

Guidance for Geography Users

Library

Technical Documentation

Updates

Contact Us

# **Geography Program**

// Census.gov / Our Surveys & Programs / Geography Program

Geography is central to the work of the Census Bureau, providing the framework for survey design, sample selection, data collection, tabulation, and dissemination. Geography provides meaning and context to statistical data.

Read More

#### Featured

About

Find out more about the Geography Program at the Census Bureau.

#### Interactive Maps

Work with interactive mapping tools from across the Census Bureau.

## **Geographic Support**

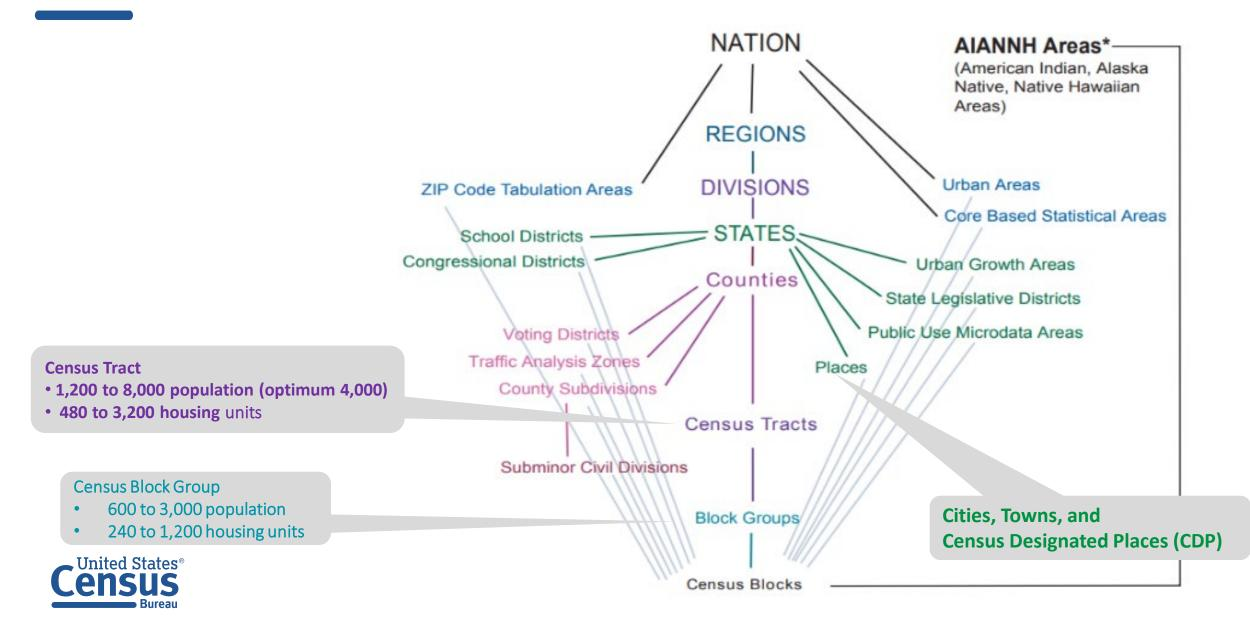
Geographic Support Program (GSP) Strategic Plan – Fiscal Year 2022 Through Fiscal Year 2026 [8.1 MB]

This GSP Strategic Plan provides a roadmap of activities and priorities for its execution for fiscal years 2022 – 2026.

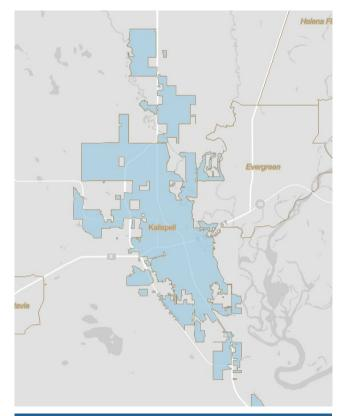
https://www.census.gov/programs-surveys/geography.html



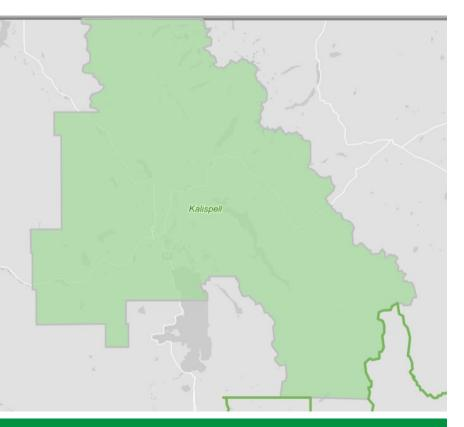
## **Census Geography Hierarchy**



# **Why Geography Matters**



Place Level: City of Kalispell Population 18 yrs. + : 19,438 Veterans Status: 1,824 (9.4%)



Micropolitan Area: Kalispell Population 18 yrs. + over: 87,543 Veterans Status: 7,795 (8.9%)



ZCTA: Kalispell 59901 Population 18 yrs. + over: 28,971 Veterans Status: 4,782 (16.5%)



## **Table Types**

#### **Decennial Tables**

- P = Population
- H = Housing
- T0 = Detailed Demographic and Housing Characteristics File
- G State = Decennial Post-Enumeration Survey
- DP01 Demographic Profile

#### **American Community Survey**

- Detailed Tables
  - B Base Table
  - C Collapsed Table
- Subject Tables
- Ranking Tables
- Geographic Comparison Tables (GCT)

#### **Population Estimates Tables**

- PEPANNRES = Annual Estimates
- NA = National Monthly Population
- NST EST = Annual Estimates

- Supplemental Tables (K20)
- Experimental Estimates (XK)
- Data Profiles (DP)
- Narrative Profile (NP)
- Comparison Profiles (CP)
- Selected Population Profile (S0201



https://www.census.gov/programs-surveys/acs/data/data-tables/table-ids-explained.html

## **Decoding Table Identifiers**

# **B** 05 003 A

First digit Identify Table Type B = Base DP = Data Profile S = Subject

Next 2 digits Identify Subject of Table Next 3 digits Uniquely Identify Topic within Subject area Race Iteration Selected Tables Only:

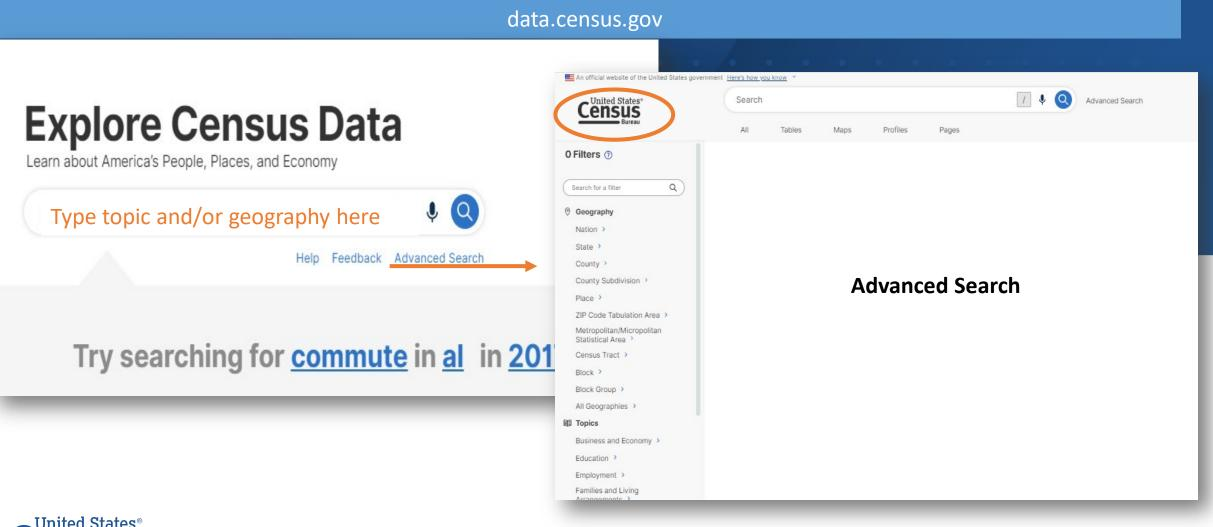
A = White Alone B = Black/African American Alone C = AIAN Alone D = Asian Alone E = Native Hawaiian & Other Pacific Islander Alone F = Some Other Race Alone G = Two or More Races H = White Alone, Not Hispanic I = Hispanic or Latino



https://www.census.gov/programs-surveys/acs/data/data-tables/table-ids-explained.html

# Demo for finding Tables: https://www.census.gov/data/tables.html







Case Study 1: What is the population of Helena, MT?

1. Type the geographic area in the global search field:

## **Explore Census Data**

Learn about America's People, Places, and Economy

## Helena, MT

Q Helena city, Montana

- Q Helena-West Helena city, Arkansas
- Q Helena city, Alabama
- ${\sf Q}\,$  Alabaster-Helena CCD, Shelby County, Alabama

Use Advanced Search...

Helena city, Montana P... Helena city, Montana is a city, town, place equivalent, and township located in Montana.

 $\times$ 

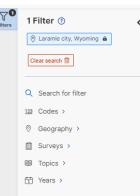
a'



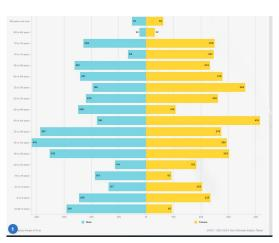
## **Geographic Profile**

Select from the drop down or hit enter, type your place

## data.census.gov returns options:



## Total Population in



a. Identifies in the Filters 1 item:

Helena, MT

- A list of tables about this geographic area, with an option to select the first table sharing 2020 Census Total Population.
  - Facts, with options to
     <u>View Profile</u> or select
     related Searches, and
     scrolling down shares
     graphs, tables and
     closeup of map area.

https://data.census.gov/profile/Whitefish\_city,\_Montana?g=160XX00 US3079825



**Data Profile** – most frequently requested data for the four subject areas:

DP02 - Social Characteristics — includes Education, Marital Status, Relationships, Language Spoken, Grandparents...

<u>DP03 - Economic Characteristics</u> — includes Income, Employment, Occupation, Commuting to Work...

<u>DP04 - Housing Characteristics</u> — includes Occupancy and Structure, Housing Value and Costs, Utilities...

<u>DP05 - Demographic Characteristics</u> — includes Sex and Age, Race, Hispanic Origin, Housing Units...

#### Case Study 2:

I want to know the general characteristics, such as employment for Montana?

- 1. Type in the global search field: **DP or DP03**
- 2. Select geography from the Filter menu on left, select geography type: State
- 3. To narrow search, select from list that opens to the right, selecting: Montana

#### Helpful hints:

When making a geography selection, select the lowest level of geography you want to search for data. *i.e.:* County, within state of Montana



Multiple like geographies in a single search.

Subject Table – provides details (sub-details) about topics.

### Helpful hints:

- Users can cross tabulate data by selecting multiple topics. i.e.: veterans, disability, education.
- However, may experience no results if too many topics are listed for cross-tabulations due to privacy disclosure/ compromise identity.



Case Study 3:

For all counties in Montana, how many veterans are disabled and what is the education level of the veterans?

- Using Filter Menu, make selections for 1 geography type, with multiple geographies.
  - 1. Select Counties
  - 2. within Montana
  - 3. From the filtered list, select All Counties within

#### Montana

- 2. Using Topics in Menu Filter,
  - 1. Select Population and People
  - 2. From the sub-topic list Veterans

#### Measuring America—People, Places, and Economy

U.S. Department of Commerce U.S. Census Bureau Washington, DC 20233

www.census.gov



#### **Kimberly Davis**

Data Dissemination Specialist Data Dissemination and Training Branch Customer Liaison & Marketing Services Office 303-503-7047 kimberly.ann.davis@census.gov



@uscensusbureau

# **THANK YOU!**

