MSDI Land Cover Updates

Montana State Library Commission Meeting June 9th, 2021



Montana Land Information Plan State FY 2020-2021

MSDI Land Cover Priorities

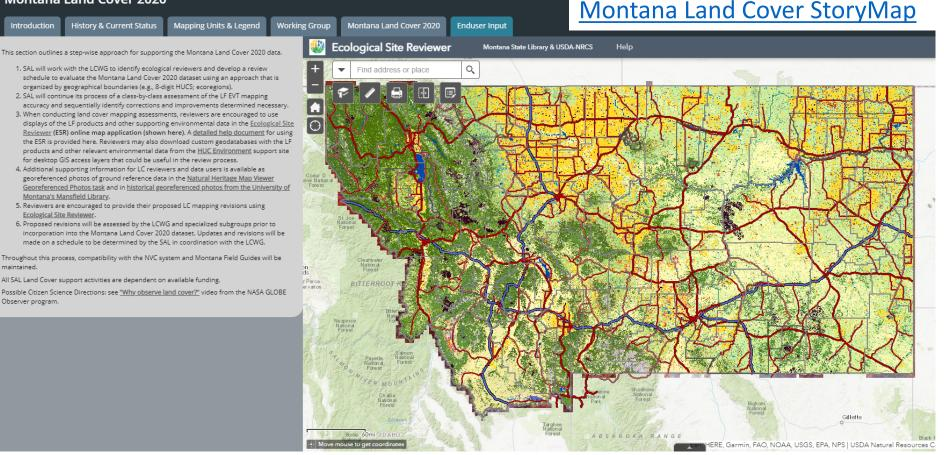
- Convene a land cover working group to identify partner needs and develop a plan for comprehensive revisions to the current MSDI Land Cover theme.
- b. Provide an interim Land Cover basemap that follows existing methods and takes advantage of new ecological systems mapping available for Montana through the GAP/LANDFIRE program.
- c. Perform a preliminary evaluation of the interim Land Cover basemap

<u>Tier 2 Priorities</u>: Development of geographic information systems that support on-going government workflows and build GIS capacity



Montana Land Information Plan State FY 2020-2021


Montana Land Cover 2020



a. Convene a land cover working group to identify partner needs and develop a plan for comprehensive revisions to the current MSDI Land Cover theme.



Montana Land Information Plan (2020-2022)



a. Convene a land cover working group to identify partner needs and develop a <u>plan</u> for comprehensive revisions to the current MSDI Land Cover theme.



Montana Land Information Plan State FY 2020-2021

SERVICES AGENCIES

NCIES LOGIN

SEARCH MONTANA.GO

GEOGRAPHIC INFORMATION CLEARINGHOUSE

| What are you looking for? | Search GIS Data List | Search |
|---------------------------|----------------------|--------|
| More Search Options > | | |

Land Use/Land Cover

The Land Cover/Land Use (LCLU) database records all Montana natural vegetation, land cover and land use, classified from satellite and aerial imagery, mapped at a scale of 1:100000, and interpreted with supporting ground-level data.

The Land Use/Land Cover (LULC) Framework records natural biological communities, disturbances (e.g., pests and invasive species, fire), and human activities. Map units are based on an Ecological Systems mid-scale classification adapted for Montana and can be crosswalked to the US National Vegetation Classification.





Data and Documentation

Montana Land Cover Working Group

The Montana Land Cover Working Group invites participation from all users. User input on land cover mapping activities can provide valuable information for enhancing the preliminary Montana Land Cover (MTLC) 2020 dataset that is currently under development. Please see our Land Cover Story Map for details and current updates.

MSDI Montana Land Use/Land Cover Data

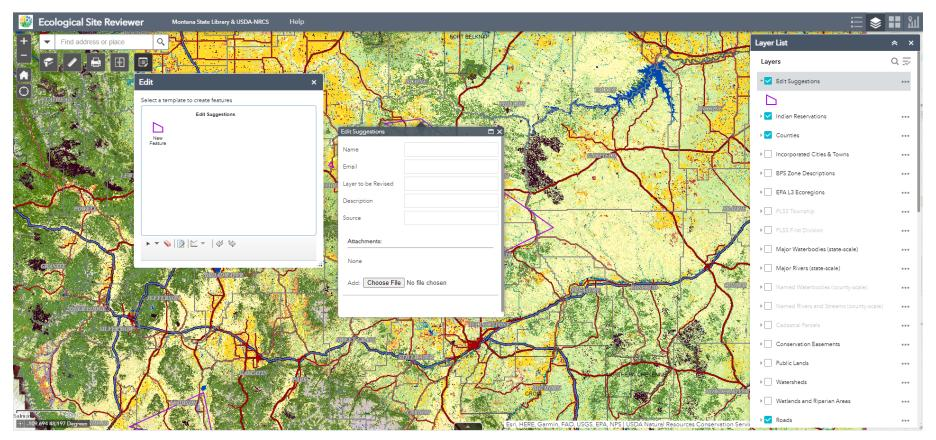
Land Use/Land Cover data are provided for the entire state of Montana as an Esri file geodatabase. The data are stored in the Montana State Plane Coordinate System.

Land Use/Land Cover Framework Web Service

b. Provide an <u>interim Land Cover basemap</u> that follows existing methods and takes advantage of new ecological systems mapping available for Montana through the <u>GAP/LANDFIRE</u> program.



Ecological Site Reviewer

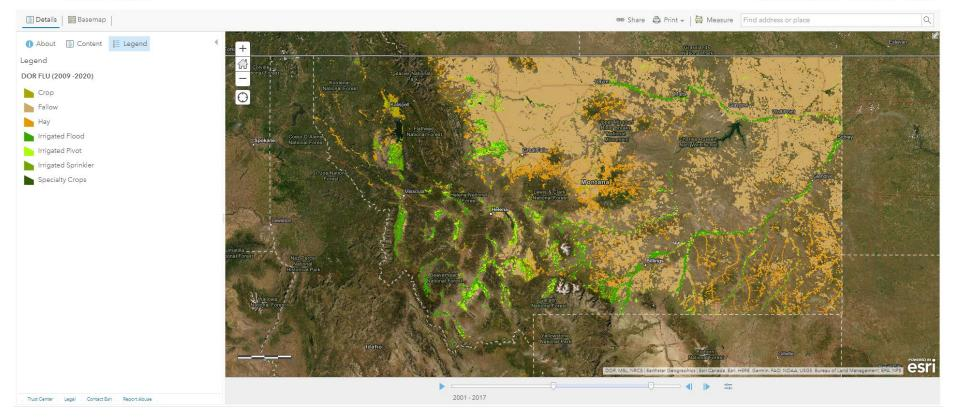


https://montana.maps.arcgis.com/apps/webappviewer/index.html?id=ee8f63e72e204c45 94dd6ccea68749b6

Landover Timeseries

ArcGIS 🗵 Landcover Timeseries

Open in new Map Viewer Modify Map 🙎 Sign In



Agricultural Land Use Change 2009 - 2020

https://arcg.is/bTyeK



Montana Land Information Plan State FY 2021-2022

MSDI Land Cover Priorities

- a. Carry forward activities outlined in the adopted MSDI Land Cover Plan and work to extend the current plan.
- b. Automate Land Cover maintenance and update schedule.
- c. Continue outreach and coordination efforts through the MSDI Land Cover Working Group

